HIMACHAL PRADESH FOREST DEPARTMENT WILDLIFE WING

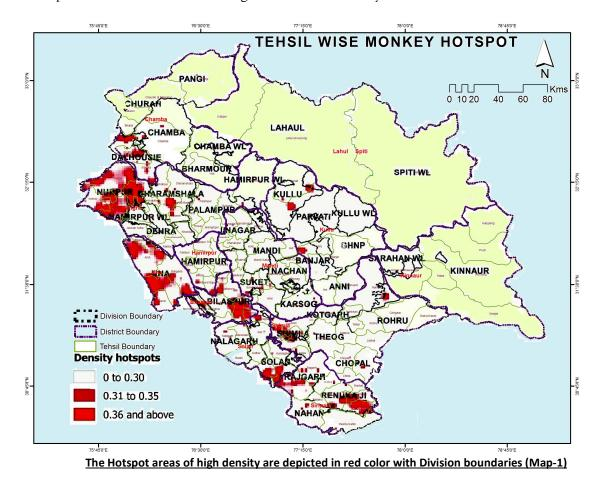
No. W	/L/ Monkey Population Estimation/	Dated Shimla-171001, the
From:	Pr. CCF (Wildlife) & Chief Wildlife Warden, H.P. Shimla -171001	
То:	Pr. Secretary (Forests) to Govt of HP, Shimla-171002	
Subject:	Monkey Population Estimation of RI Recommendation for inclusion into t	1
Sir,		

Please refer to your office letter No. FFE-B-F96)-5/2010-1 dated 22nd June 2015, and in continuation to this office, Lr No. WL/Monkey Population Estimation/3663 dated 16.9.2015, (for declaring monkey as vermin in Shimla urban), No. 6043 dated 9.2.2016 (for declaring monkey as vermin for the entire state), where in a proposal was submitted to your good office for getting the Rhesus macaque declared as a vermin under sec 62 of the Provisions of Wildlife (Protection) Act, 1972.

But, now keeping in view the directions contained in GOI letter No. I-26/2014-WL-I9pt) dated 4th June 2015, copy of which was endorsed to your office as well, where in it was desired, to consider revising the proposal with the district/tehsil/village boundaries to define such areas of hot spots of monkeys, instead of administrative boundaries of forest divisions, where the notification should be applicable, a revised proposal is prepared and re submitted as under.

3. As per the final report of estimation of Rhesus macaque (Macaca mulatta) suitable area of habitat for rhesus macaques was found to be 27276.83 sq. km. Northern parts of HP comprising high altitude alpine habitats are not suitable for rhesus macaques. Although overall trend of population compared to two previous estimations is showing a decline in HP, but some of the divisions viz. Rohru, Renukaji, Bilaspur, Palampur, Nurpur, Dharamshala, Pangi and Dalhousie have shown a sharp increase in population, probably due to migration of individual macaques after sterilisation as sometimes they are not accepted by their own social groups. At least, 10 divisions namely Sarahan WL, Shimla, Anni, Rajgarh, Suket, Kullu WL, GHNP, Chamba, Bharmour and Nalagarh have shown a marginal change, thus the situation of conflict remained same.

Based on the density calculations of monkey groups, considering a 4. density of >0.36 and above as a hot spot (place of maximum conflict with humans), and by superimposing monkey hot spot map prepared by the wildlife wing on the tehsil map of the state, a total of 39 Tehsils out of 75 in 12 districts of the state have been identified as monkey hotspots (troubled zone, which needs immediate intervention) as depicted below (Table-I), where the monkey problem needs to be managed by culling only. The revised map with tehsil boundaries and the hot spots depicted in the map is attached for ready reference (the northern portion of the map shown in different colour, i.e. lime green, is absolutely devoid of monkeys). The delineation up to village boundaries was not done as the same is not feasible, as there were no detailed raster maps available in the department, or Bhuvan GIS Lab (Dept. of Envv) showing even tehsil/village boundaries in the state. Also, if the village is chosen as a unit, not only depicting villages will be too cumbersome, but also monkeys keep migrating between villages (average home range is 5 sq km) depending upon the availability of food etc., thus making it infructuous, as a village not notified as hot spot may turn out to be a hot spot or vice versa, with the migration of the monkeys with in no time.



SI No.	Name of District	No. of tehsils	Name of Tehsils
1	Chamba	4	Dalhousie, Bhatiyat, Sihunta, Chamba
2	Kangra	7	Nurpur, Indora, Fatehpur, Jawali, Kangra,
			Palampur, Baroh
3	Una	5	Bharwain, Amb, Una, Haroli, Bangana,
4	Bilaspur	5	Ghumarwin, Nainadevi, Bilaspur Sadar, Namhole,
			Darlaghat
5	Shimla	4	Shimla Urban, Shimla Rural, Rampur, Nerwa
6	Sirmour	5	Pachhad, Rajgarh, Renuka, Shillai, Kamrau
7	Kullu	3	Manali, Kullu, Sainj
8	Hamirpur	2	Badsar, Bijhari
9	Solan	3	Nalagarh, Kasauli, Solan
10	Mandi	1	Sundarnagar
Total no of hotspots		39	

The Tehsil wise Hotspot areas identified in HP of density >0.36 groups/sq km-Table-1

5. A brief perusal of the attacks on human beings by monkeys, since the process of monkey sterilization in the state in 2006 reveals that, there is an increase in the no. of attacks, the maximum being in 2013-14

Year	2006-07	2007-08	2008-09	2009-10	2010-11	2011-12	2012-13	2013-14	2014-15	2015-16
No of attacks	18	71	112	163	402	399	358	513	59	102
Compensation paid in lakhs	0.55	3.38	5.57	8.92	16.99	20.08	15.80	24.24	1.38	2.38

Year wise no of attacks by monkeys and compensation paid thereof in lakhs

6. A perusal of the above data reveals that, in the last 3 years alone, reportedly there were 674 no of monkey attacks and a compensation of Rs. 28 lakhs has been disbursed from the state exchequer for the sufferers on account of attack by the macaques. Though the efforts have been made in the past to segregate these sterlised monkeys and house them in an enclosure namely "Semi Free Ranging Vanar Vatika" till their behavior is stabilized in the proximity of the MSCs, the same is still awaiting a nod from CZA.

7. Though the sterilisation programme has been running successfully in the state, since 2006-07, and more than 51% of the estimated population of the macaques in the state have been sterilised, yet, there is a need to eliminate the monkeys by culling as they have become commensal permanently. As on date the 'Monkey Management' is the most challenging issue for the wildlife wing and the Government; and facing

great hardships due to public criticism. But monkeys have virtually acquired the status of a pest (though not declared) to agriculture, horticulture and human habitations (due to their Commensal behavior). But all monkeys including Rhesus is a protected species in India, coming under Schedule II-Part I as per the provisions of Wildlife (Protection) Act, 1972. On the other hand the monkeys have become the biggest public nuisance today. They destroy crops (kitchen gardens, orchards), bite people, contaminate the drinking water in storage tanks and there by transmit diseases, steal things, tear clothes, snap telephone and electricity wires, cable TV and dish TV set up, broad band wires, break tube lights, street lights/bulbs, vehicle window wipers, rear view mirrors, create dents on the roof of the parked vehicles by jumping on them, raiding crops, stealing and snatching edible items from the passers by creating panic among the people, sometimes even risking their lives (people fall from roof out of fear of the monkeys), steal food by gaining entry into homes, snatch articles (Jhaku temple in Shimla) thus the human-monkey conflict is always on rise, sometimes resulting into casualties.

8. Long term solution for the human-monkey conflict management includes controlling their population by taking preventive measures such as sterlisations which is already in action, on the other hand short term or immediate solution include the elimination of a sizeable population of monkeys, which have permanently become commensal in behaviors and are coming in conflict with the humans and have turned out to be crop damaging. Though during 2004, feeding of monkeys in public places except temple premises was prohibited within Shimla Municipal Limits, under section 302 of Municipal Corporation Act, but the same is not applicable in other parts of the state, hence, the forest department is helpless in controlling feeding of monkeys by public.

9. The wildlife wing has already exhausted all possible deterrents but the impact of the attempts made to prevent the menace has been **insignificant**. Not with standing the efforts made by the wildlife wing, the public at large is dissatisfied with the results. The last but not the least, the matter is being raised time and again in the Hon'ble HP Vidhan Sabha for discussion and the Government is put to an embarrassing situation. Now, the Hon'ble Forest Minister has assured the house that all possible efforts will be made to get the monkey declared as vermin under relevant provision of WLP Act 1972.

Keeping in view the above alarming situation, it is requested that, the case may be recommended to Government of India, for declaring the Rhesus macaque (*Macaqua mulatta*) as a "Vermin" by invoking the powers under Section 62 of the WL (Protection) Act 1972, for an initial period of one year, in the selected hot spots (tehsils) depicted in para 4 in the state of Himachal Pradesh, especially in private premises (including agriculture and horticulture fields), urban habitations, places of

public/tourism importance, but excluding the forest patches to resolve human macaque conflict in the state.

Submitted for favor of further immediate necessary action please.

Encl: Detailed hot spot map

Yours faithfully,

Principal Chief Conservator of Forests (Wildlife) & Chief Wildlife Warden, Himachal Pradesh- Shimla-I

٠

Endt No. As above Dated

Copy to Pr CCF (HoFF), HP, Shimla for favour of information and further necessary action

Principal Chief Conservator of Forests (Wildlife) & Chief Wildlife Warden, Himachal Pradesh- Shimla-I

THROUGH SPL MESSENGER

HIMACHAL PRADESH FOREST DEPARTMENT WILDLIFE WING

No. WL/ Monkey Population Estimation/ Dated Shimla-171001, the

From: Pr.CCF (Wildlife) & Chief Wildlife Warden, H.P.

To: Addl. Chief Secretary (Forests) to Govt of HP, Shimla-171001

Subject: Monkey Population Estimation of Rhesus Macaques in HP-Recommendation to be included in the category of Vermin-Reg.

Sir,

In continuation to this office, Lr No. WL/Monkey Population Estimation/3663 dated 16.9.2015, your office Lr No. FFE-B-F(6)-5/2010-1 dated 24.3.2015 and in furtherance of your office Lr No. FFE-B-F(6)-5/2010-1 dated 16.9.2015, addressed to Jt. Director (Wildlife), GOI, where in a proposal was submitted to MoEF&CC, for declaring the Rhesus macaque as a vermin in the Shimla Municipal corporation for a period of 6 months under the Provisions of Wildlife (Protection) Act, 1972, but so far no decision of the Government of India, has been received in this regard so far.

In this connection, the proposal is re-submitted, keeping in view the directions contained in your letter dated 24.3.2015 quoted supra and the public reports of ever increasing monkey menace in the state, a state wide survey for Monkey Population Estimation has been carried out by the Wildlife wing, during the period from 30th June to 2nd July, 2015 under the guidance of primate expert, Dr H Kumara of SACON (Salim Ali Centre for Ornithology and Natural History) Coimbatore, an autonomous body under MoEF&CC. The data so collected from the field was under processing on the GIS platform all these days and now, the primate expert Dr H Kumara has submitted his report recently on the population of Rhesus macaque and its

density division wise, the monkey hot spots in the state Range wise and an analysis on the increase or decrease division wise.

The latest method in vogue was applied for the first time in in Himachal 3. Pradesh, in estimation of the macaques, (applied earlier in Andaman's for Long tailed macaque, Karnataka for Bonnet macaque by the same scientists), that way the state has done a pioneering work in the field of Macaque estimation. Since the entire terrain of Himachal Pradesh comprised of highly undulating mountain ranges, straight transect lines could not be established. Thus in each forest administrative beat, two to three existing trails or animal pathways (transect lines) were selected for sampling the primates and the GPS instruments were also applied where ever practicable. Each transect line was separately marked on I:15000 or I:50000 sheet whatever was available in digital form/hard copy, and three copies of the same were given to the respective teams. Each team included trained department personnel and his own assistants. A total of 2631 transects were walked consecutively for three days, between 06:00 hr and 11:30 hr or till the track is completely traversed on the same track and the tracks were fixed with GPS. Out of these, 1617 transects which were not intersecting with beat boundaries and other transects were selected for analysis. The total kilometers walked amounted to 12782.85 km. During the walk each sighting of the primate species was recorded on map and in the data sheet. Sufficient time was spent with the group to record the group size, composition and demography of the individuals in the group.

4. Coming to the analysis part, all the sampling trails and detection of monkeys were digitized on toposheets, keeping digital toposheets obtained from Survey of India by Forest Department of Himachal Pradesh using ArcGIS 9.2 (ESRI co.). A total of 8500 non-overlapping occurrence records were obtained for rhesus macaques. These occurrence records were used to model the 'realized niche' (possible extent of the niche of species) using maximum entropy algorithm available in MaxEnt.

5. As per the final report of estimation of Rhesus macaque (Macaca mulatta) by Dr H N Kumara, based on the density, average group size and suitable area available in each division, the abstract of relevant facts and figures of Macaque population in the state, is as under.

I. The estimated average home range size of Rhesus Macaque is 5 sq km

- 2. Average Group size is $3I \pm 9$ numbers
- 3. Mean Encounter Rate is 1.38 ± 1.35 groups per Km length
- 4. Total no of estimated Macaque groups is 5153 over an area (suitable
- for macaque habitation) of 27276.83 sq.km of the state, which comes to 0.18+/-0.09 group per sq km
 - 5. Total Macaque population of the state is 2,07,614

6. Over all error in estimation is 10215 or 4.92%

Suitable area of habitat for rhesus macaques was found to be 27276.83 sq. km. Northern parts of HP comprising high altitude alpine habitats are not suitable for rhesus macaques. Suitability Map is attached as A-1 Division wise breakup of the population is given in Annexure A-II. Although overall trend of population compared to two previous estimations is showing a decline in HP, due to the pioneering work done by the state of HP by sterilising I03359 no of macaques so far in 8 MSCs of the state which is again a record in the country, but some of the divisions viz. Rohru, Renukaji, Bilaspur, Palampur, Nurpur, Dharamshala, Pangi and Dalhousie have shown sharp increase in population, probably due to migration of individual macaques after sterilisation as sometimes they are not accepted by their own social groups or due to increase in religious tourism as devotees continuously encourage the migration of monkeys to the concentration of devotees who feed them or due to food available areas due to upcoming horticulture crops. At least, 10 divisions namely Sarahan WL, Shimla, Anni, Rajgarh, Suket, Kullu WL, GHNP, Chamba, Bharmour and Nalagarh have shown a marginal change, thus the situation of conflict remains standstill.

Based on the density calculation of monkey groups, considering a density of >0.35 and above as a hot spot (place of maximum conflict with humans), a total of 348 beats were identified in 83 ranges of the state, as hotspot regions and the same is depicted in the map as below. The detail of ranges falling under these hotspots is attached as Annexure A III.

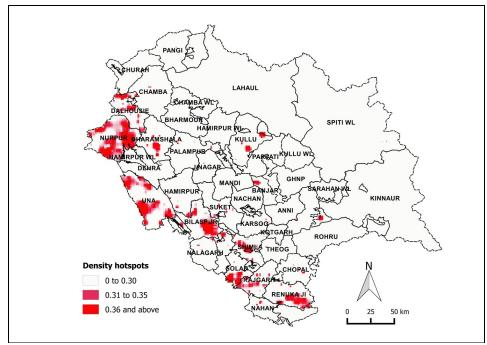


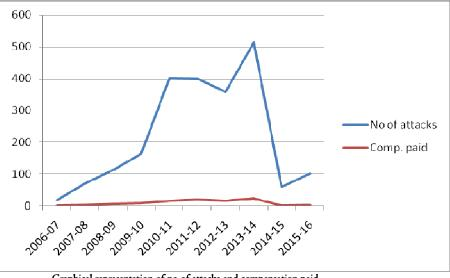
Fig 3. Hotspot areas of high density are depicted in dark color

According to the Hot spot map generated by the Primate scientists depicted above, **348 beats spread in 83 Ranges** are identified as highly problematic (Annexure II), which includes all the beats of Shimla Urban, the case of which has already stood submitted to Govt of India, and the problem is required to be addressed holistically, as per the mandate of the Government of Himachal Pradesh.

6. A brief perusal of the attacks of human beings by monkeys, since the process of monkey sterilization in the state in 2006 reveals that, there is an increase in the no. of attacks, the maximum being in 2013-14, which is reproduced as under, is presumably due to change in the behavior of the monkeys when released into their social group back after sterilization.

Year	2006-07	2007-08	2008-09	2009-10	2010-11	2011-12	2012-13	2013-14	2014-15	2015-16
No of attacks	18	71	112	163	402	399	358	513	59	102
Compensation paid in lakhs	0.55	3.38	5.57	8.92	16.99	20.08	15.80	24.24	1.38	2.38

Year wise no of attack by monkeys and compensation paid thereof in lakhs



Graphical representation of no of attacks and compensation paid

7. A perusal of the above data reveals that, in the last 3 years only, reportedly there were 674 no of monkey attacks in the state, and a compensation of Rs. 28 lakhs has been disbursed from the state exchequer for the sufferers on account of attack by the macaques. Though the efforts have been made in the past to segregate

these sterlised monkeys and house them in an enclosure namely "Semi Free Ranging Vanar Vatika" till their behaviour is sterlised in the proximity of the MSCs, the same were not approved by the CZA on the plea that they come under the definition of a zoo.

Though the sterilisation programme has been running successfully in the state, since 2006-07, and a considerable number of monkeys have already been sterilized, i.e. upto 49.78 % of the estimated population of the macaques in the state (as in June, 2015), yet, there is a need to eliminate the monkeys by culling as of now the rate of monkey trapping has come down drastically, as the monkeys have become meticulous and are not coming into traps, or those caught are found to have been either already sterilised or they were pregnant or infant etc., More, over the Animal activists are creating great number of hurdles at every stage for carrying out the sterilizations smoothly. Also, the primates are likely to live upto their full span of life i.e. up to 17-20 years, hence, the impact of these sterilizations is likely to yield results later say after 2021 or so, but as on today the rate of growth of monkey population has come down, still the conflicts are continuing with the humans unabated.

As on date the 'Monkey Management' is the most challenging issue; and 8. the wildlife wing of the HP Forest Department is facing great hardships due to public criticism. On one hand the monkeys are considered as divine incarnation and feed them profusely turning them to Commensal behavior making them to hover around the habitations, leading to conflict with humans. But, they have virtually acquired the status of a pest (though not declared) to agriculture, horticulture and human habitations (due to their Commensal behavior). But all monkeys including Rhesus is a protected species in India, coming under Schedule II-Part I as per the provisions of Wildlife (Protection) Act, 1972. On the other hand the monkeys have become the biggest public nuisance today. They destroy crops (kitchen gardens, orchards), bite people, contaminate the drinking water in storage tanks and there by transmit diseases, steal things, tear clothes, snap telephone and electricity wires, cable TV and dish TV set up, broad band wires, break tube lights, street lights/bulbs, vehicle window wipers, rear view mirrors, create dents on the roof of the parked vehicles by jumping on them, raiding crops, stealing and snatching edible items from the passers by creating panic among the people, sometimes even risking their lives (people fall from roof out of fear of the monkeys), steal food by gaining entry into homes, snatch articles (Jhaku temple in Shimla) thus the human-monkey conflict is always on rise, sometimes resulting into casualties. Long term solution for the human-monkey conflict management includes controlling their population by taking preventive measures such as sterlisations, on the other hand short term or immediate solution include the elimination of a sizeable population of monkeys at the first instance all those which are coming in conflict with the humans or crop damaging.

Though during 2004, feeding of monkeys in public places except temple premises was prohibited within Shimla Municipal Limits, under section 302 of Municipal Corporation Act, but the same is not applicable in other parts of the state, hence, the forest department is helpless in controlling feeding of monkeys by public.

9. The Govt of Himachal Pradesh has already exhausted all possible deterrents like use of Air guns, Rubber bullets, Ultrasonic Monkey repellent devices etc., but their impact to prevent the menace is **insignificant**. Local people also keep trying fire crackers, use of catapults, keeping watch dogs etc., but yet a lot of damage is caused to their crops and frequently grabbed their food articles by finding an entry into their homes, besides damaging the window panes of the cars parked in front of their homes etc., and have created a panic situation in most of the urban habitations.

Keeping in view the above alarming situation, it is requested that, the case may be recommended and forwarded to Government of India, for declaring the Rhesus macaque (Macaqua mulatta) as a "Vermin" by invoking the powers under Section 62 of the WL (Protection) Act 1972, for an initial period of one year, in 348 beats and 83 Ranges in state of Himachal Pradesh, especially in private premises (including agriculture and horticulture fields), urban habitations, places of public/tourism importance, but excluding the forest patches to resolve human macaque conflict in the state.

Submitted for favour of further immediate necessary action please.

Yours faithfully,

Principal Chief Conservator of Forests (Wildlife) & Chief Wildlife Warden, Himachal Pradesh- Shimla-I

ANNEXURE -II

DIVISION	Density	Average	Рорі	ulation e	ation estimation			
	(strip area)	group size	2004	2013		2015		
Bilaspur circle								
BILASPUR	0.33	33	12383	9151		13810		
KUNIHAR	0.19	38	7569	5310		6035		
NALAGARH	0.13	38	2021	2996		3114		
SHIMLA WL	0.25	22	4405	867		964		
Chamba circle								
BHARMAUR	0.06	35	1491	1916		1839		
СНАМВА	0.14	38	6912	7648		7888		
CHURAH	0.13	31	16370	4854		2756		
DALHOUSIE	0.39	40	28077	8404		10869		
PANGI	0.22	45	1409	973		2764		
Dharamshala cir	cle							
DHARAMSHAL	0.2	36	13787	6841		8884		
А	0.2	50	13707	0041		0004		
NURPUR	0.37	30	18885	12548		14931		
PALAMPUR	0.24	31	16319	6340		8676		
Dharamshala W	ilflife North C			1				
CHAMBA WL	0.06	32	182	1026		419		
HAMIRPUR WL	0.11	4	1538	1989		154		
GHNP Circle				T				
GHNP	0.25	14	1860	1684		1231		
KULLU WL	0.1	26	3349	2000		1611		
Hamirpur Circle								
DEHRA	0.11	35	0	8601		6246		
HAMIRPUR	0.17	25	13487	11772		5541		
UNA	0.34	31	11798	20454		18174		
Kullu Circle								
KULLU	0.27	7 16	5 407	75 35	97	3052		
PARVATI	0.07	/ 10	596	54 29	49 424			
SERAJ	0.24	1 22	2 245	51 38	68 2088			
Lahul	0) (0		0	0		
Mandi circle	Mandi circle							
JOGINDERNAGAR	R 0.16	5 38	3 1004	46 94	30	4609		
KARSOG	0.17	7 38	3 705	55 59	16 3611			
MANDI	0.14	4 38	3 680	08 53	48	4128		
NACHAN	0.15	5 34	4 676	67 44	22	3129		

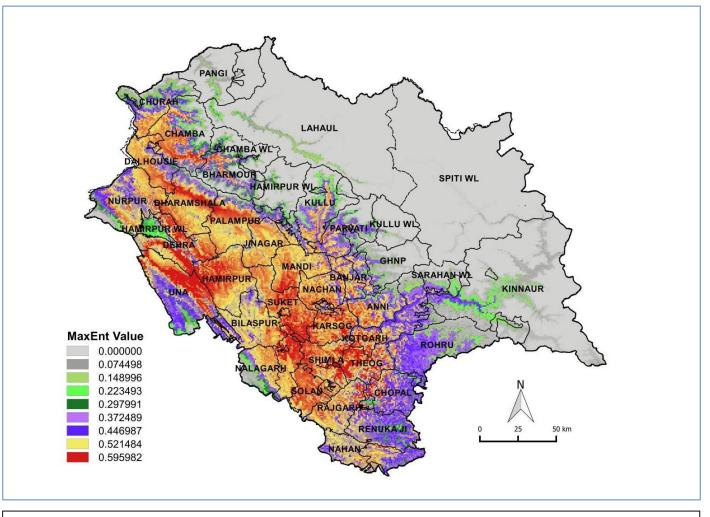
7797 5743 2546 9905					
2546					
2546					
0005					
3303					
12466					
5319					
3015					
575					
730					
2465					
3293					
4855					
5580					
2092					
1166					
Shimla Wildlife South					
673					
964					
0					
207614					

Annexure III- Circle wise names of Ranges with number of beats falling under density hotspots

Circle	Division	Range	Beat
		Bharari	6
		Ghumarwin	5
	Bilaspur	Jhandutta	5
		Sadar	13
Bilacour		Swarghat	5
Bilaspur	Kusihar	Arki	2
	Kunihar	Darla	2
		Kohu	2
	Nalagarh	Nalagarh	1
		Ramshehar	1
	Chamba	L/Chamba	2
	Churah	Bhalei	1
		Army Area	1
Chamba		Bakloh	7
Chamba	Dalhousie	Bhattiyat	8
		Chowari	8
		Dalhausie	9
	Pangi	Killar	1
	Dharamshala	Dharamshala	2
		Kangra	9
		Lapiana	2
		Malan	1
		Indora	14
Dhawawahala		Jawali	13
Dharamshala	Nurpur	Kotla	9
		Nurpur	15
		Rey	15
	Palampur	Palmpur	2
		Naina Devi	1
	Hamirpur WI	Pong Dam	1
Chan		Inderkila National Park	1
Ghnp	Kullu Wl	Karsog	1
	Dobro	Dehra	2
	Dehra	Nagrrota Surian	1
	Hamirnur	Barsar	3
Hamirnur	Hamirpur	Bijhari	3
Hamirpur		Amb	9
		Bangana	1
	Una	Bharwain	12
		Ramgarh	7

		Una	13
	Banjar	Sainj Range	3
Kullu		Naggar	5
	Kullu	Patalikuhal	1
		Patlikuhal	2
	Joginder Nagar	Ladbharol	1
	Karsog	Seri	3
Mandi		Jaidevi	3
	Suket	Kangoo	1
		Suket	1
	Nahan	Jamta	2
	Nahan	Trilokpur	1
		Bhagani	2
	Paonta Sahib	Girinagar	1
		Majra	1
		Narag	7
	Rajgarh	Rajgarh	4
		Sarahan	5
Nahan	Renuka Ji	Kafotta	8
Nahan		Nohra	1
		Renuka Ji	6
		Sangrah	1
		Shillai	4
		Dharampur	8
		Kandaghat	1
	Solan	Parwanu	11
		Solan	1
		Subathu	1
Domour	Anni	Arsoo	1
Rampur	Rampur	Rampur	1
		Chopal	2
	Chopal	Deya	1
		Nerwa	2
		Bhajji	2
Shimla		Dhami	6
Shiffid	Shimla	Koti	2
		Mashobra	8
		Taradevi	6
	Theog	Theog	1
	Shimla (Urban)	Chaura Maidan	8
	Sarahan WI	Dharanghati	1
Shimla WI South	Chinala M/I	Renuka Ji	2
	Shimla Wl	Simbalbara	2
Total No Of Ranges	Beats In Hotspot Rang	es: 83 / Beats 348	348





Himachal Pradesh with Forest Divisions showing the suitable habitat of Rhesus macaques modeled by MaxEnt

HIMACHAL PRADESH FOREST DEPARTMENT WILDLIFE WING

No. WL/ Monkey Population Estimation/ Dated Shimla-171001, the

From:	Pr.CCF (Wildlife) &	To: Addl. Chief Secretary (Forests)
	Chief Wildlife Warden, H.P.	to Govt of HP, Shimla-171001

Subject: Monkey Population Estimation Survey- Estimation of Rhesus Macaques in Shimla Urban-Reg

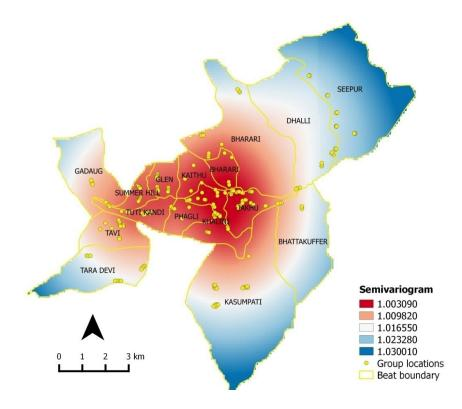
Sir,

In continuation to this office Lr No. WL/Monkey Census/2736 dated 29.7.2015, it is submitted that, the state wide survey for Monkey Population Estimation has been carried out during the period from 30th June to 2nd July, 2015. Whereas, the Data collected from the field is being uploaded into the GIS platform, so far the data pertaining to 132 Ranges has been uploaded, out of a total of 195 Ranges in the state. The estimation for the whole of the state, is likely to take some time, meanwhile as desired by your good office, Dr H Kumara, the Primate scientist from Coimbatore, has been asked to compile the data for Shimla City (Urban) area which included 8 beats of Shimla Urban Division (complete) and the 9 Beats of Shimla (T) Division, adjoining the Urban periphery from where the monkeys, keep moving in and out of the city limits.

2. The area which was included for estimating the Macaque population, comprised of 17 beats spread over in 9 Blocks and 3 Ranges of Shimla Forest Division (T) and Shimla (Urban) Division.

3. As per the report of estimation of Rhesus macaque (*Macaca mulatta*) received on e mail from Dr H Kumara today, the abstract of relevant facts and figures of Macaque population of Shimla city, is given as under

- 7. The average home range size of Rhesus Macaque is 5 sq km
- 8. Mean Encounter Rate for Shimla Urban is 1.15 <u>+</u>0.77 groups per Km length
- 9. Estimated Density of Macaques is 0.75 group per Sq. Km.
- 10. Total Macaque population of Shimla (Urban) is 2,451.5 or say **2,452 no. in** 105.45 sq km.
- 11. Hot spot generation: The Macaque hot spot map generated is given as under



According to the Hot spot map generated by the Primate scientist depicted above, out of 17 beats, 8 beats are identified as highly problematic hot spots from the point of monkey menace, and they are namely Summer Hill, Glen, Kaithu, Bharari, Jakhu, Khalini, Phagli and Tutikandi beats in Shimla urban/peripheral areas of city limits.

The last survey conducted during 2013, reveals that the population of Shimla Urban was estimated at 1464, and the 9 beats of Shimla (T) division was 829, the total was 2293, which was based on a total head count method, which was considered as an approximate and outdated method, hence, the current method based on scientific and statistical principles known as "Fixed Strip Transect method "was adopted, based on habitat suitability model, according to which the estimation figures are 2452, which is considered to be more authentic method. Submitted for favour of your kind information and further necessary action please.

Yours faithfully,

Principal Chief Conservator of Forests (Wildlife) & Chief Wildlife Warden, Himachal Pradesh- Shimla-1